



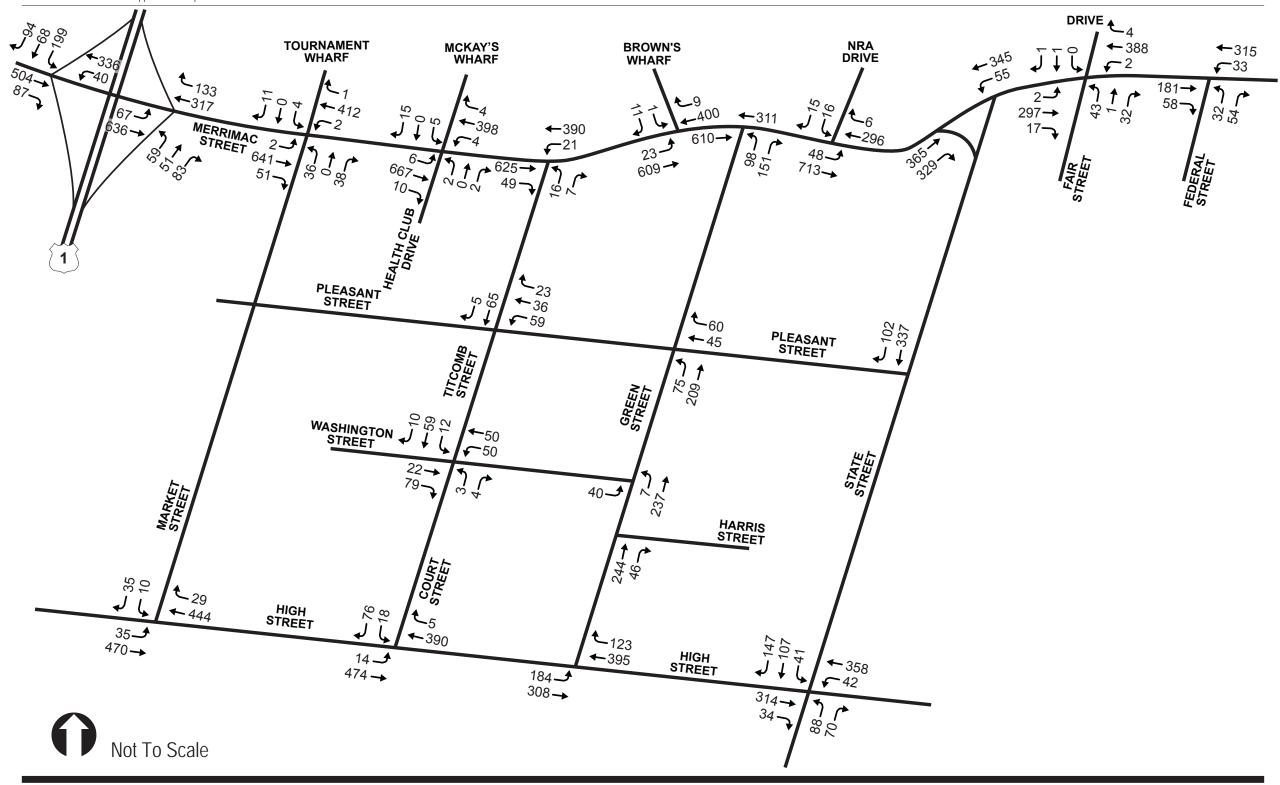
Legend

Study Area Intersections (Existing)



Study Area Intersections (Proposed)

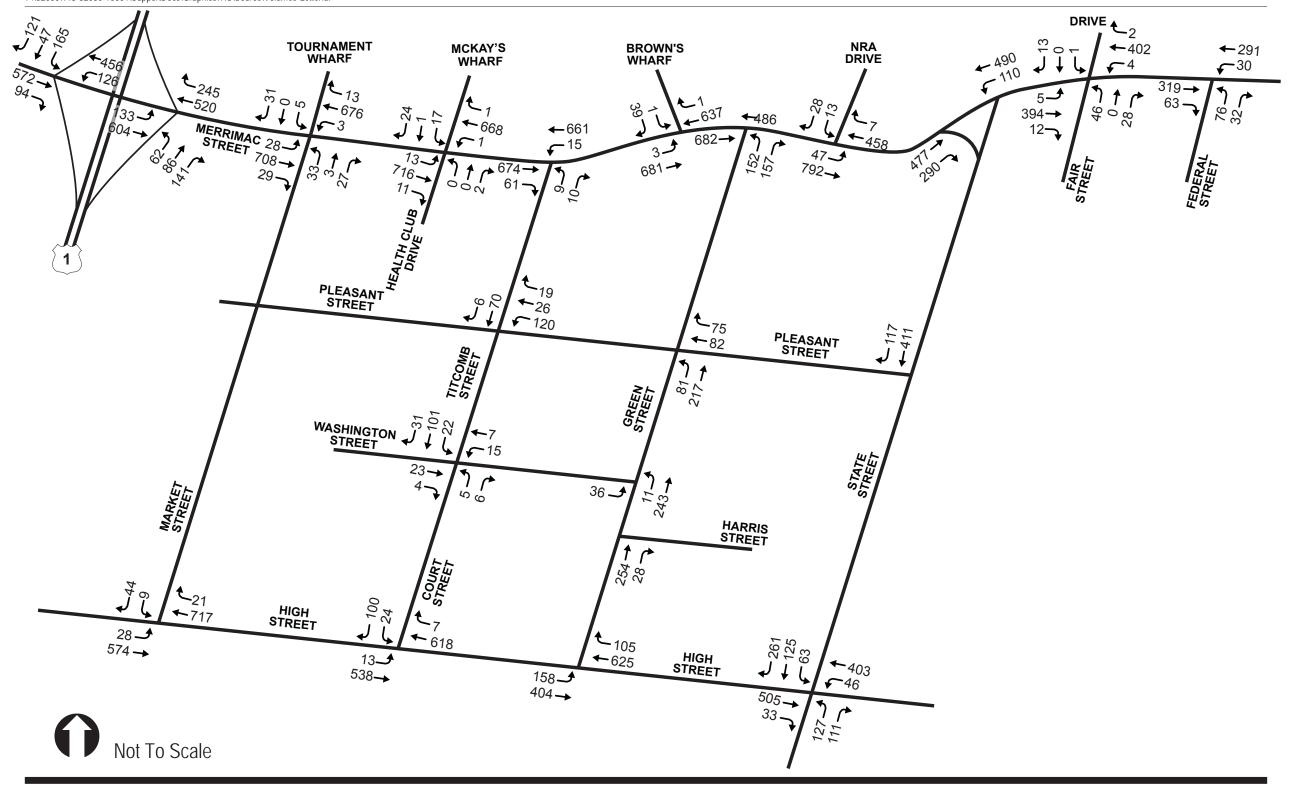
Downtown Circulation Study Newburyport, Massachusetts





Downtown Circulation Study Newburyport, Massachusetts

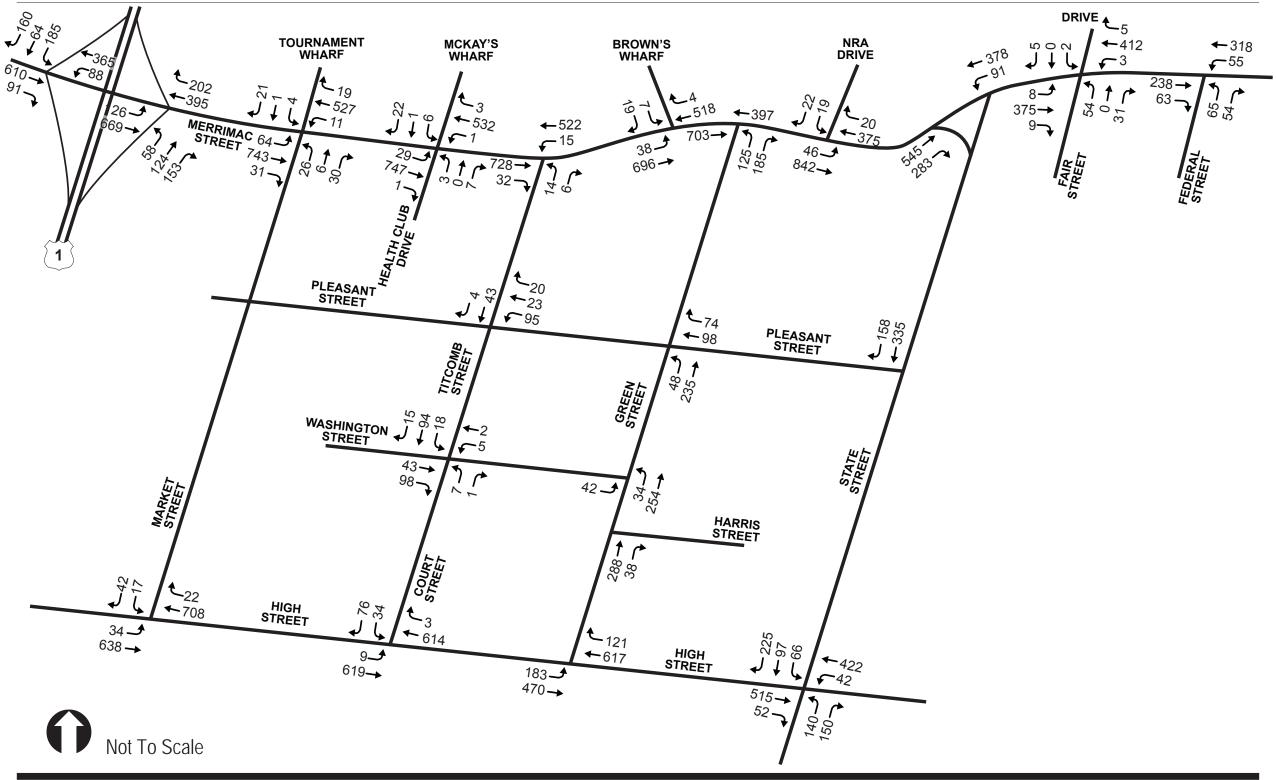
2017 Existing AM Peak Hour Volumes





Downtown Circulation Study Newburyport, Massachusetts

2017 Existing PM Peak Hour Volumes

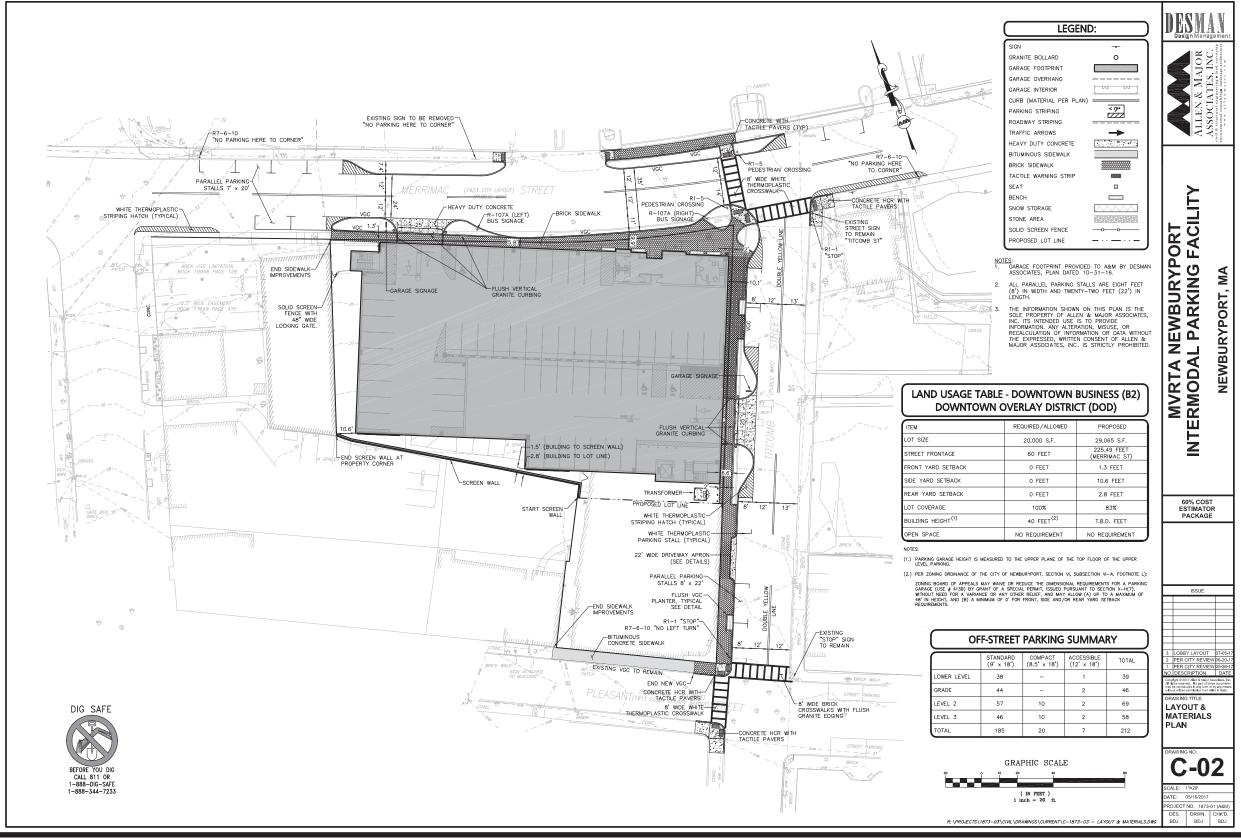




Downtown Circulation Study Newburyport, Massachusetts

2017 Existing Saturday Peak Hour Volumes

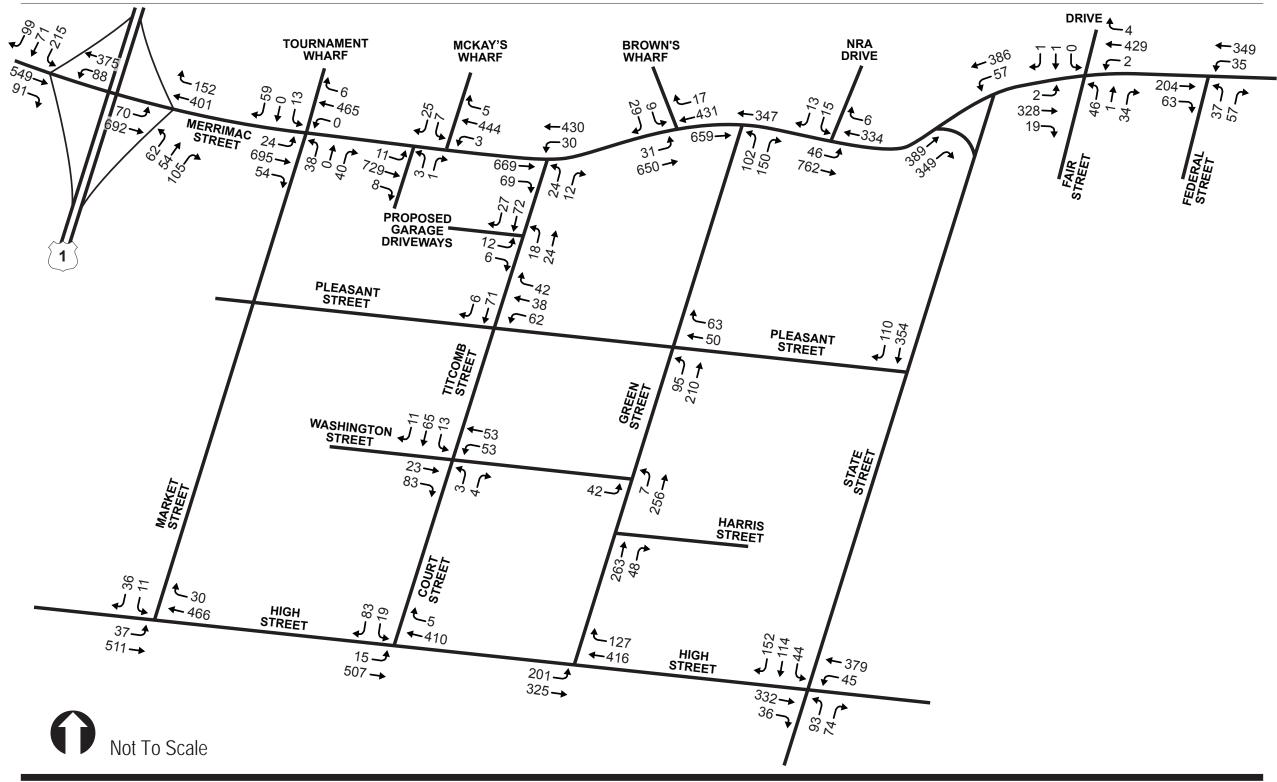
Figure **4**





Downtown Circulation Study Newburyport, Massachusetts

Intermodal Parking Facility
Site Access
Improvements

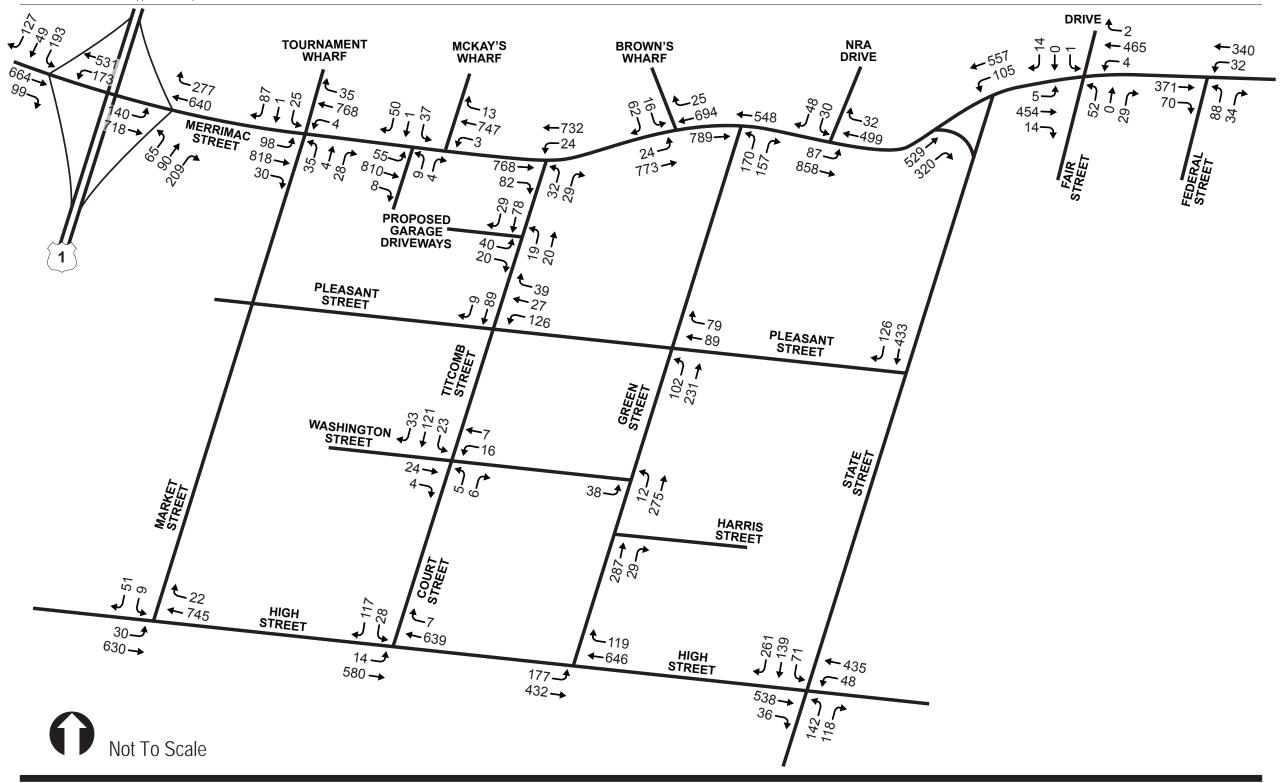




Downtown Circulation Study Newburyport, Massachusetts

2027 AM
Peak Hour Volumes
with Current Circulation

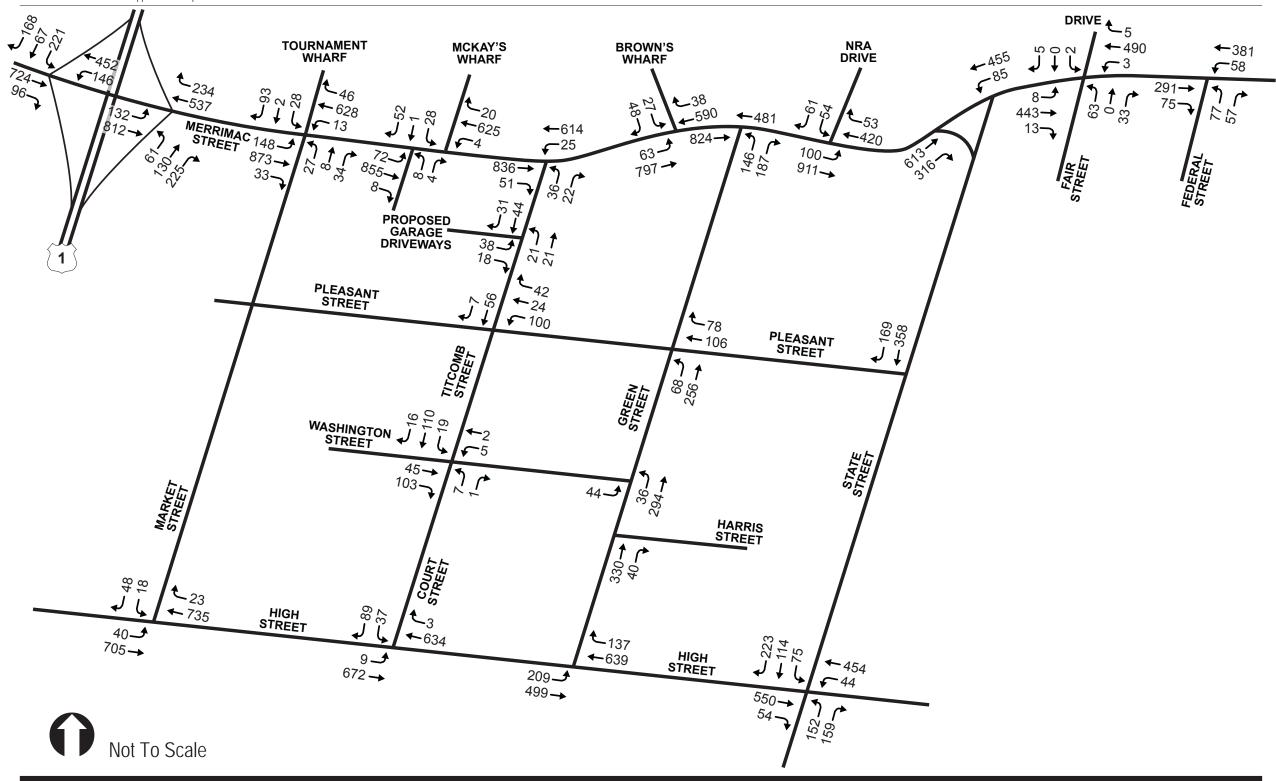
6





Downtown Circulation Study Newburyport, Massachusetts

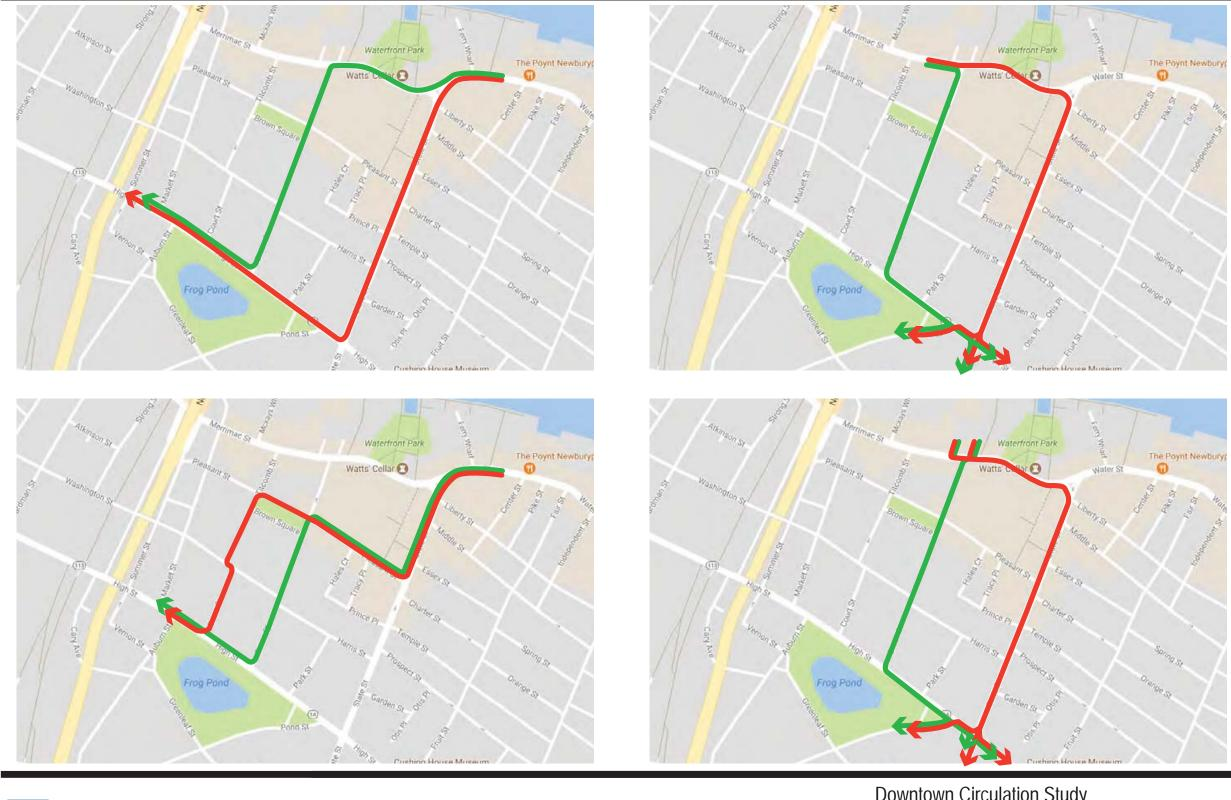
2027 PM
Peak Hour Volumes
with Current Circulation



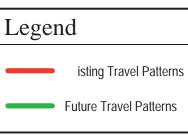


Downtown Circulation Study Newburyport, Massachusetts

2027 Saturday
Peak Hour Volumes
with Current Circulation





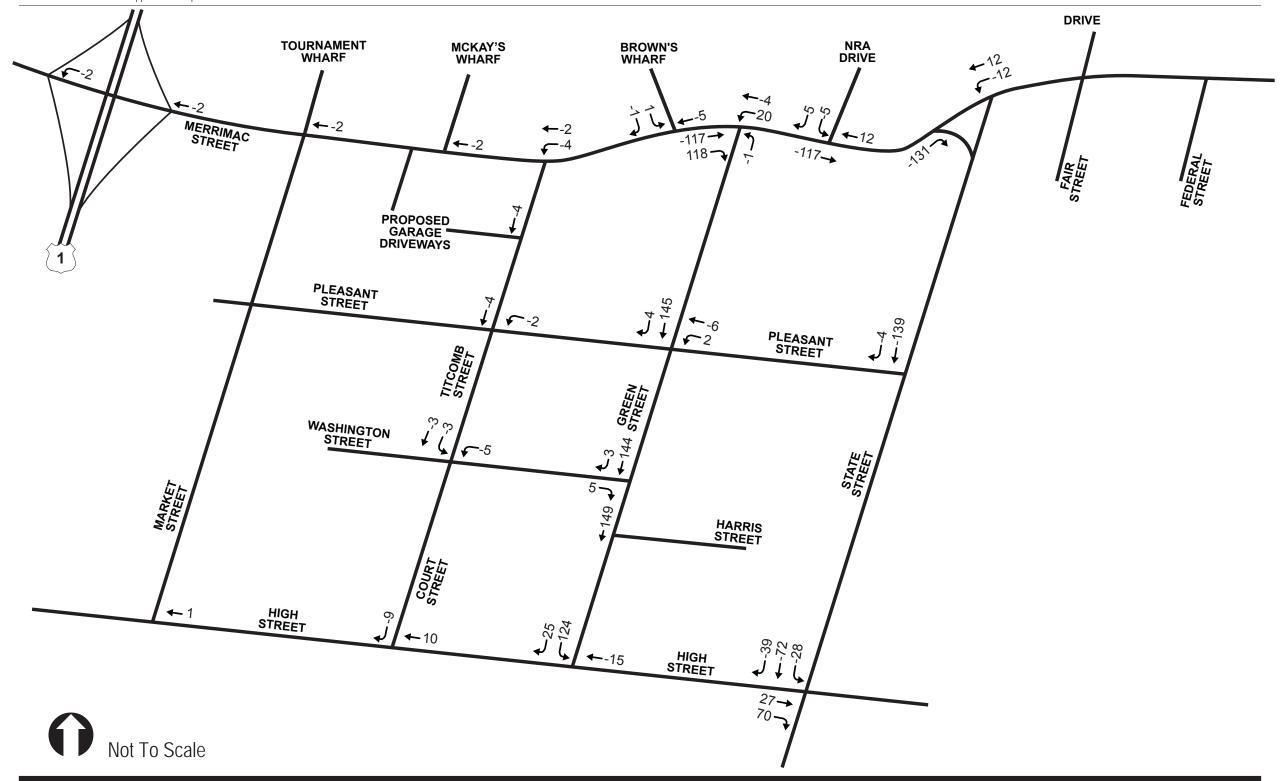




Downtown Circulation Study Newburyport, Massachusetts

Potential Tra ic Diversions

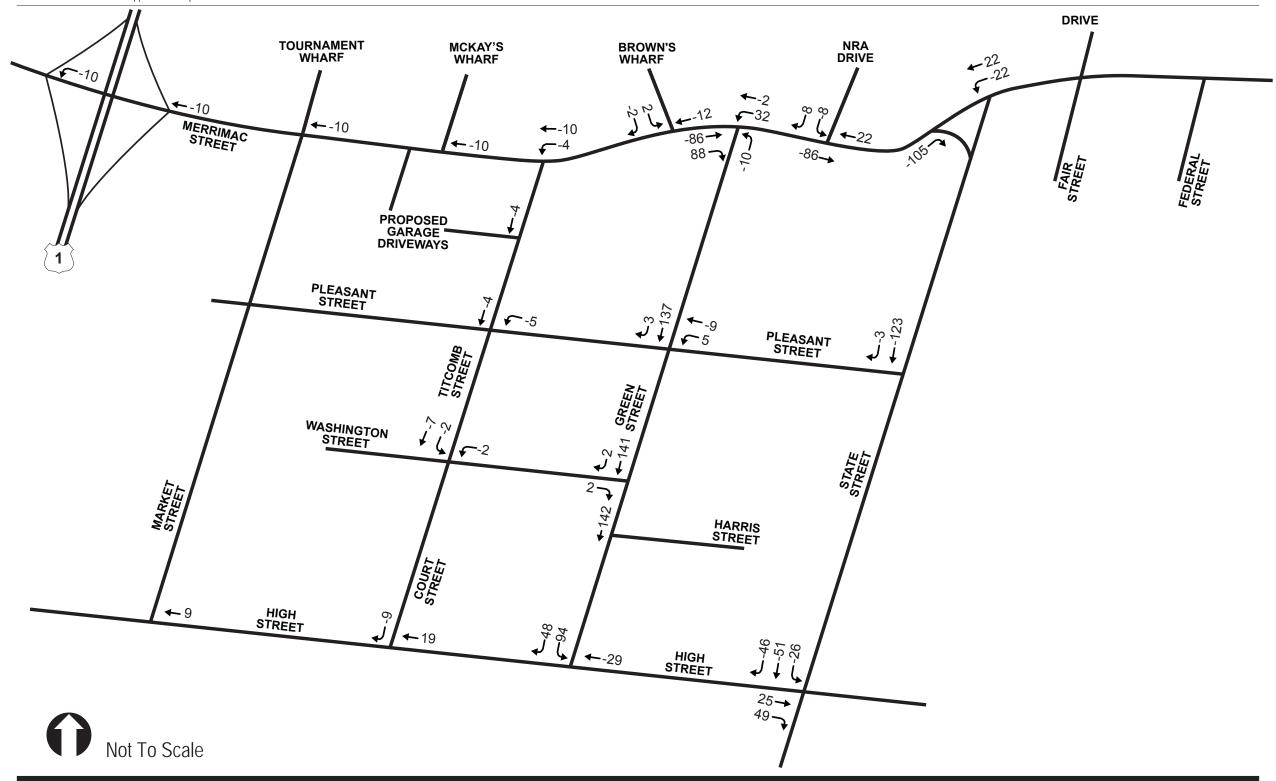
Figure





Downtown Circulation Study Newburyport, Massachusetts

Two-Way Green Street
Traffic Diversions
AM Peak Hour

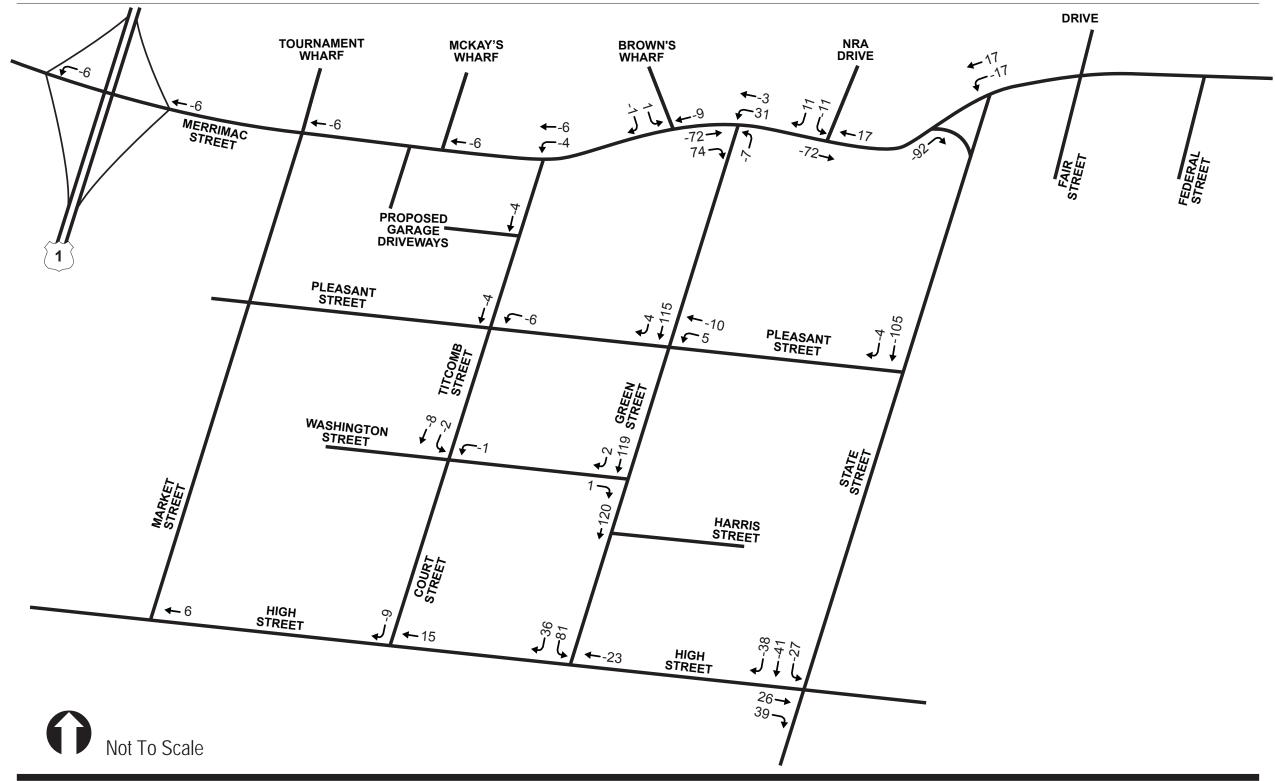




Downtown Circulation Study Newburyport, Massachusetts

Two-Way Green Street Traffic Diversions PM Peak Hour

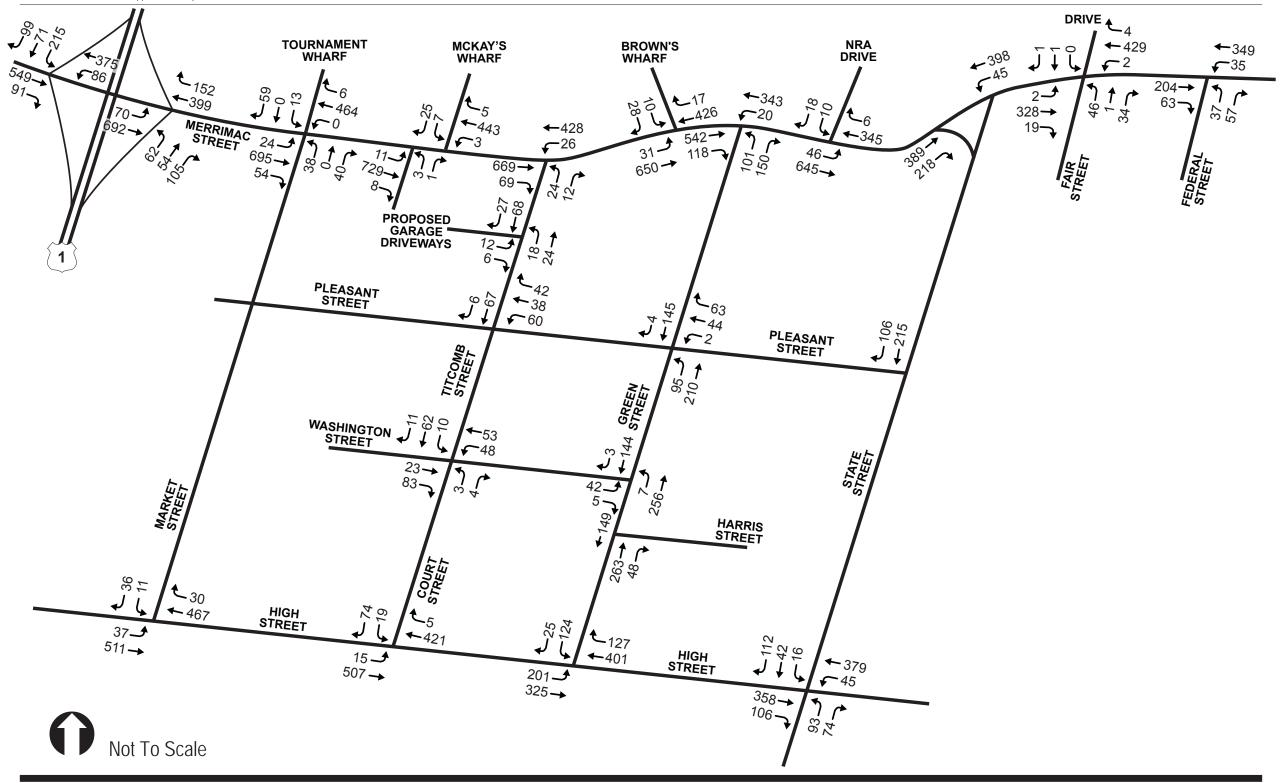
11





Downtown Circulation Study Newburyport, Massachusetts

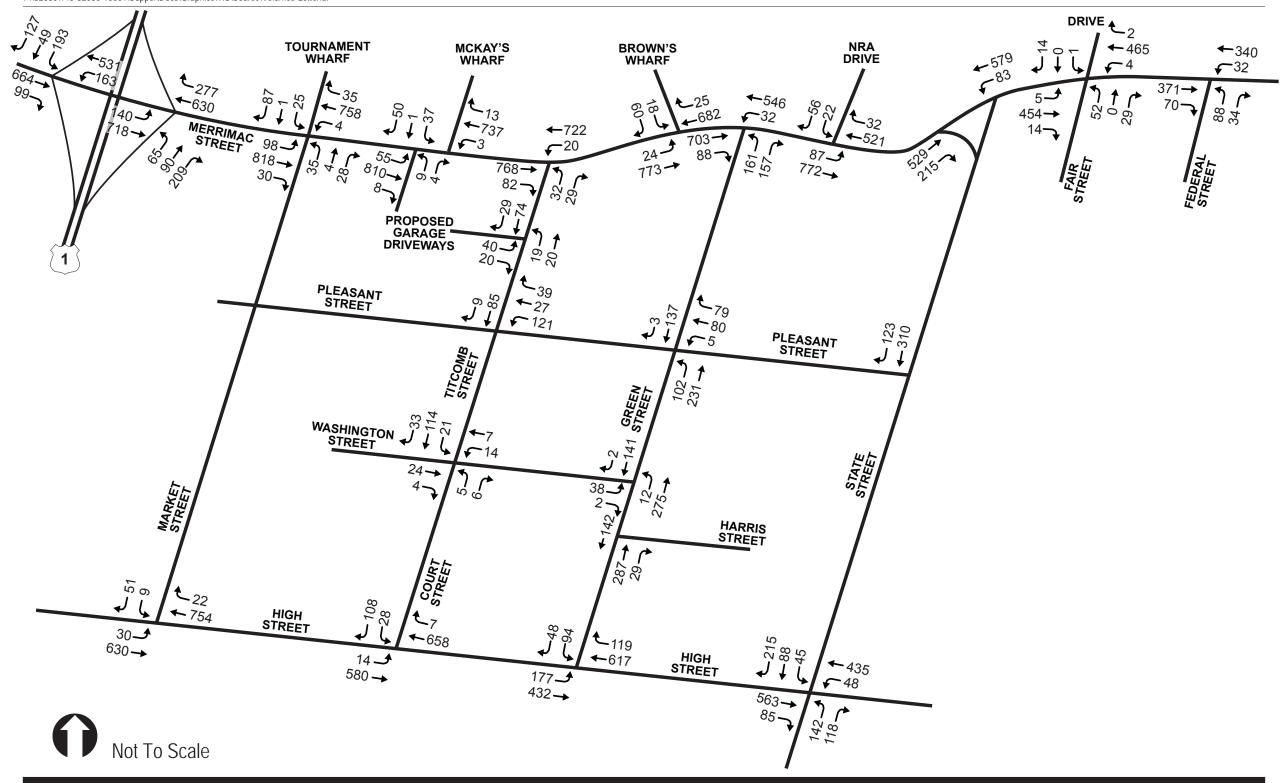
Two-Way Green Street
Traffic Diversions
Saturday Peak Hour





Downtown Circulation Study Newburyport, Massachusetts

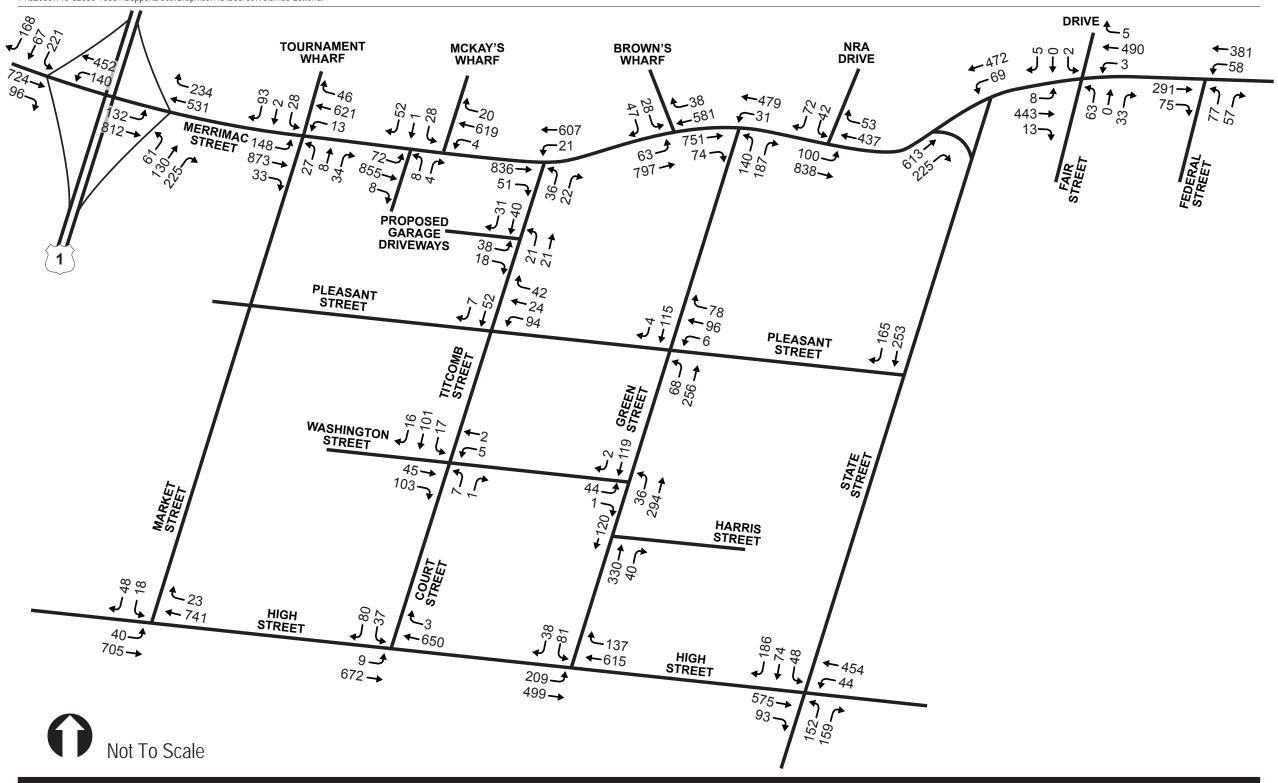
2027 AM
Peak Hour Volumes
with Two-Way Green Street 13





Downtown Circulation Study Newburyport, Massachusetts

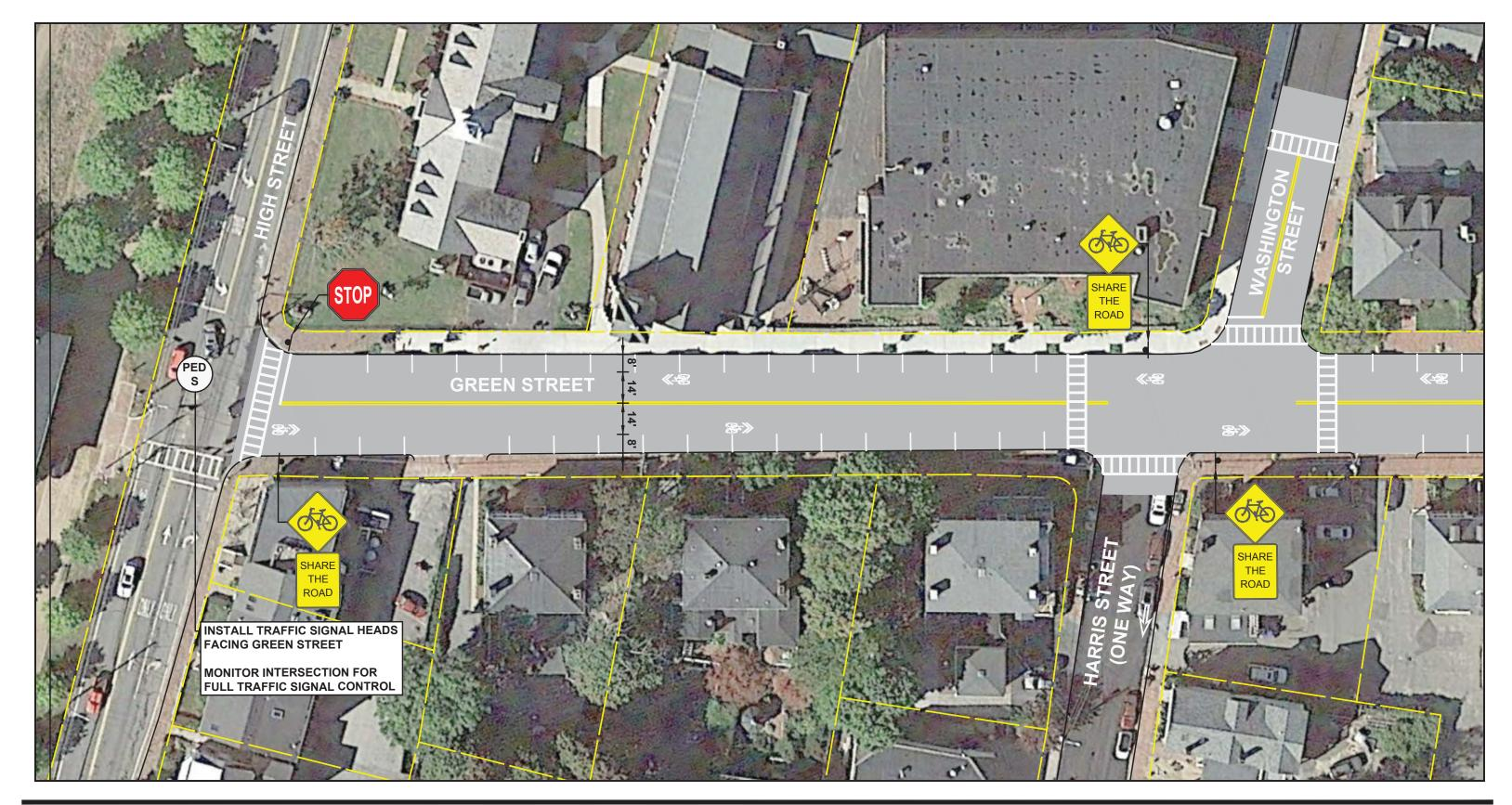
2027 PM
Peak Hour Volumes
with Two-Way Green Street 14





Downtown Circulation Study Newburyport, Massachusetts

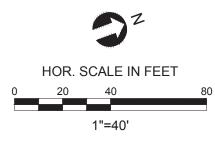
2027 Saturday
Peak Hour Volumes
with Two-Way Green Street **15**



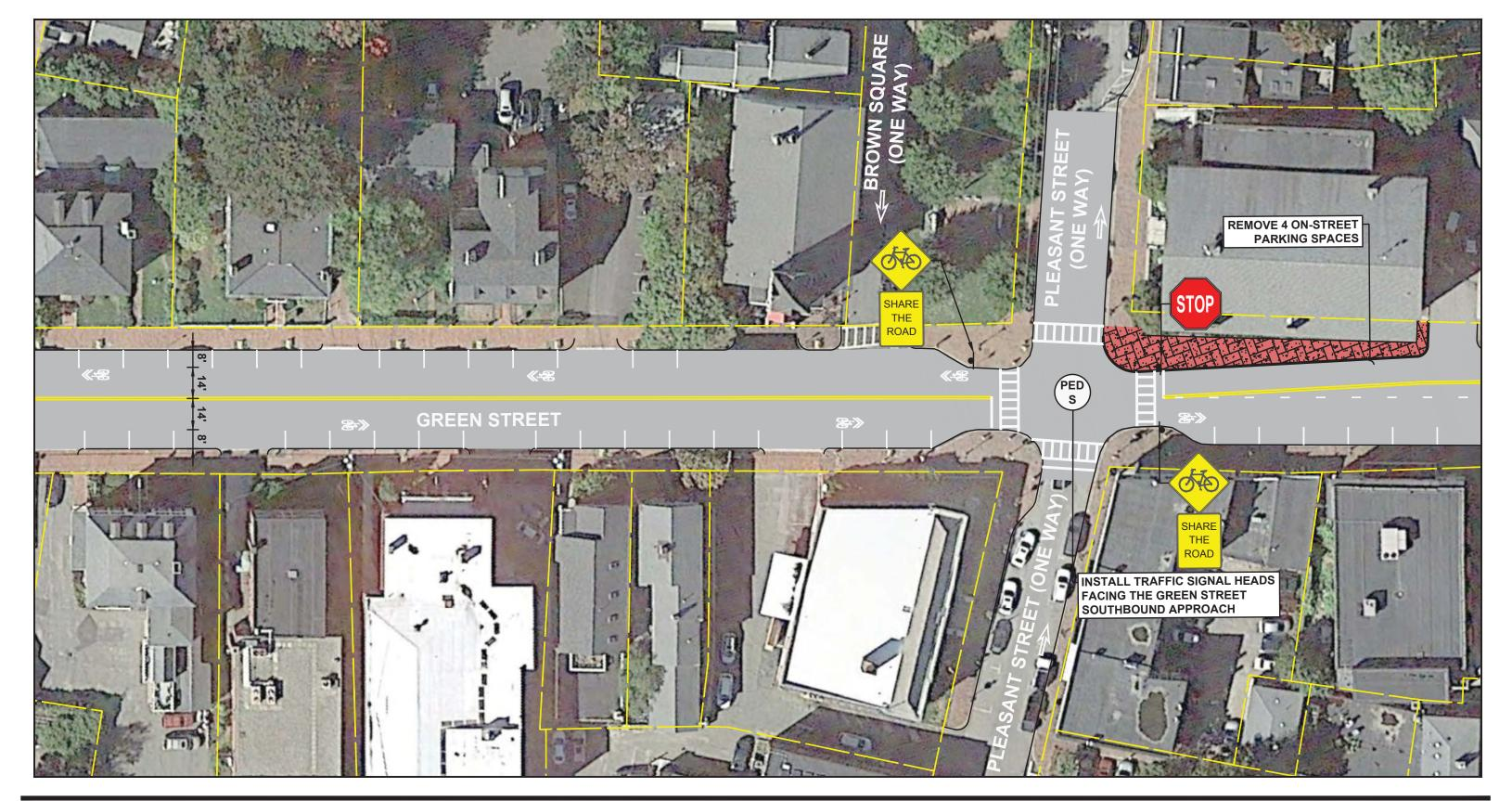
P:\32030\143-32030-15001\CAD\ModelFiles_HD (Conceptual Design - GREEN ST CORRIDOR)-rev.dwg 12/6/2018 4:44:50 PM



100 Nickerson Road Marlborough, MA 01752 508.786.2200 www.tetratech.com



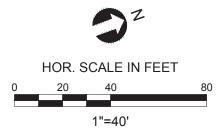
Downtown Circulation Study Newburyport, Massachusetts Two-Way Green Street Conceptual Design



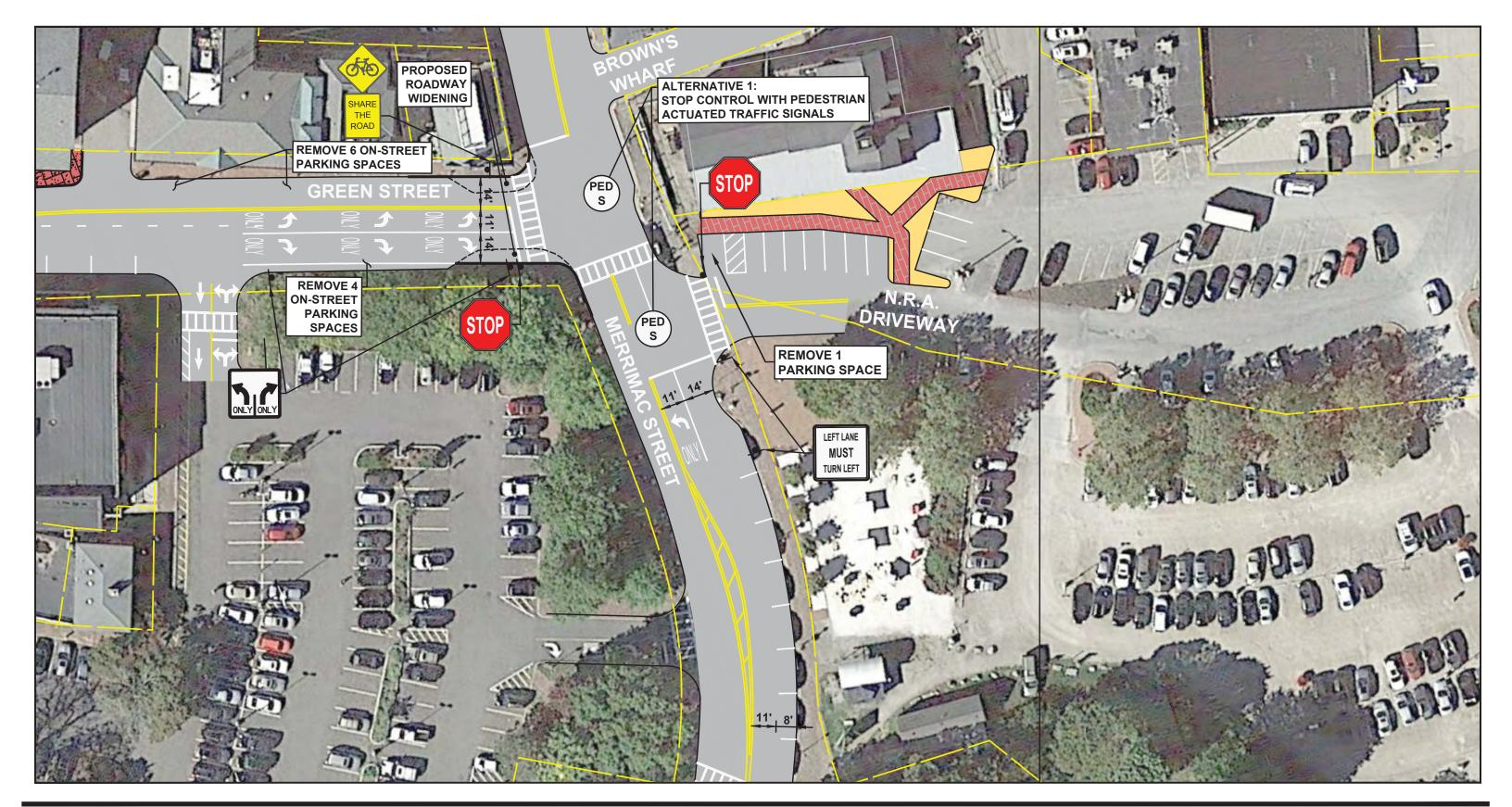
P:\32030\143-32030-15001\CAD\ModelFiles_HD (Conceptual Design - GREEN ST CORRIDOR)-rev.dwg 12/6/2018 4:32:10 PM



100 Nickerson Road Marlborough, MA 01752 508.786.2200 www.tetratech.com



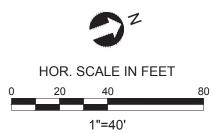
Downtown Circulation Study Newburyport, Massachusetts Two-Way Green Street Conceptual Design



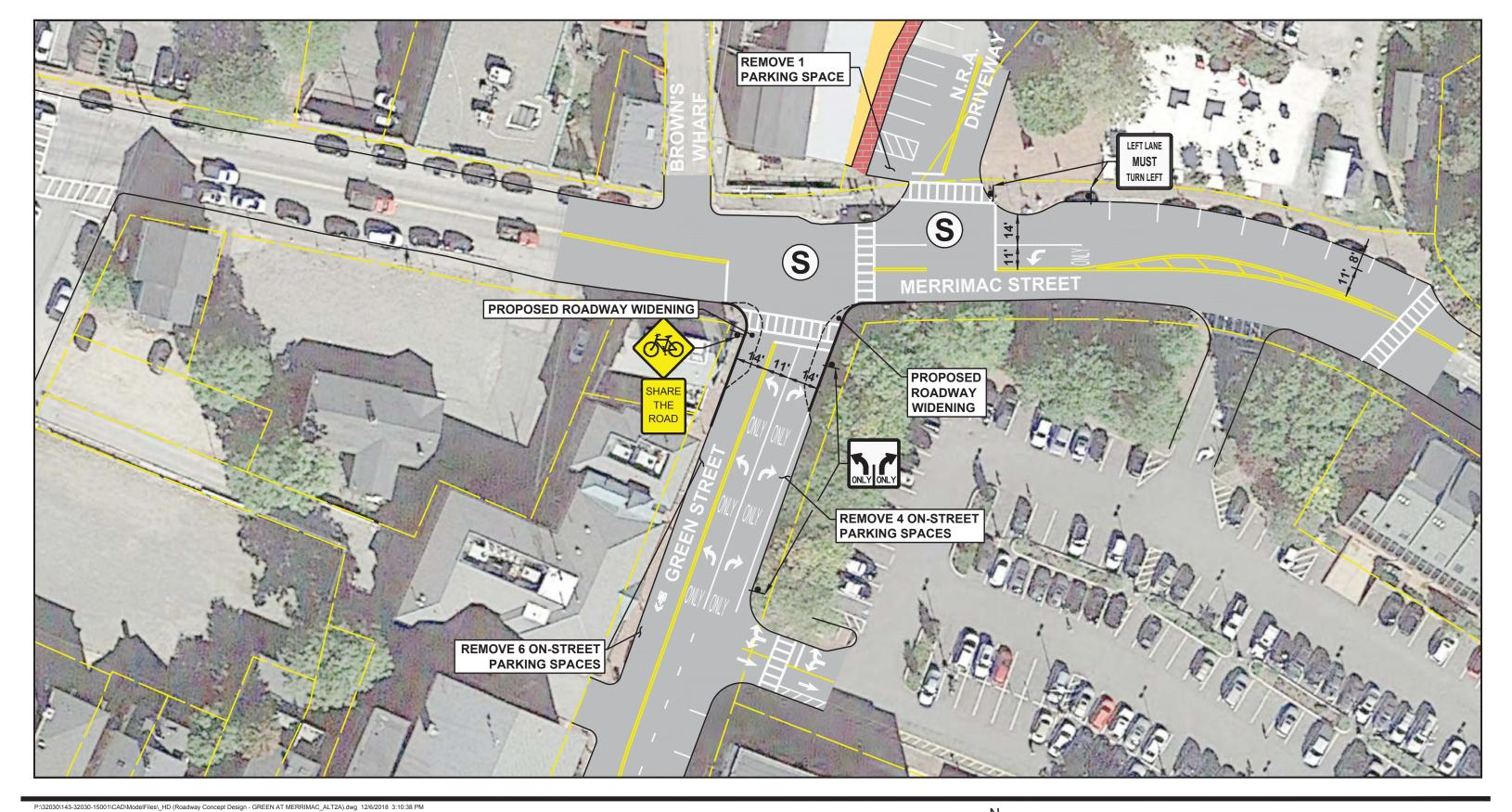
P:\32030\143-32030-15001\CAD\ModelFiles_HD (Conceptual Design - GREEN ST CORRIDOR)-rev.dwg 12/6/2018 5:27:41 PM



100 Nickerson Road Marlborough, MA 01752 508.786.2200 www.tetratech.com

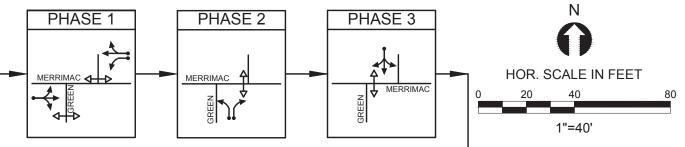


Downtown Circulation Study Newburyport, Massachusetts Two-Way Green Street Conceptual Design

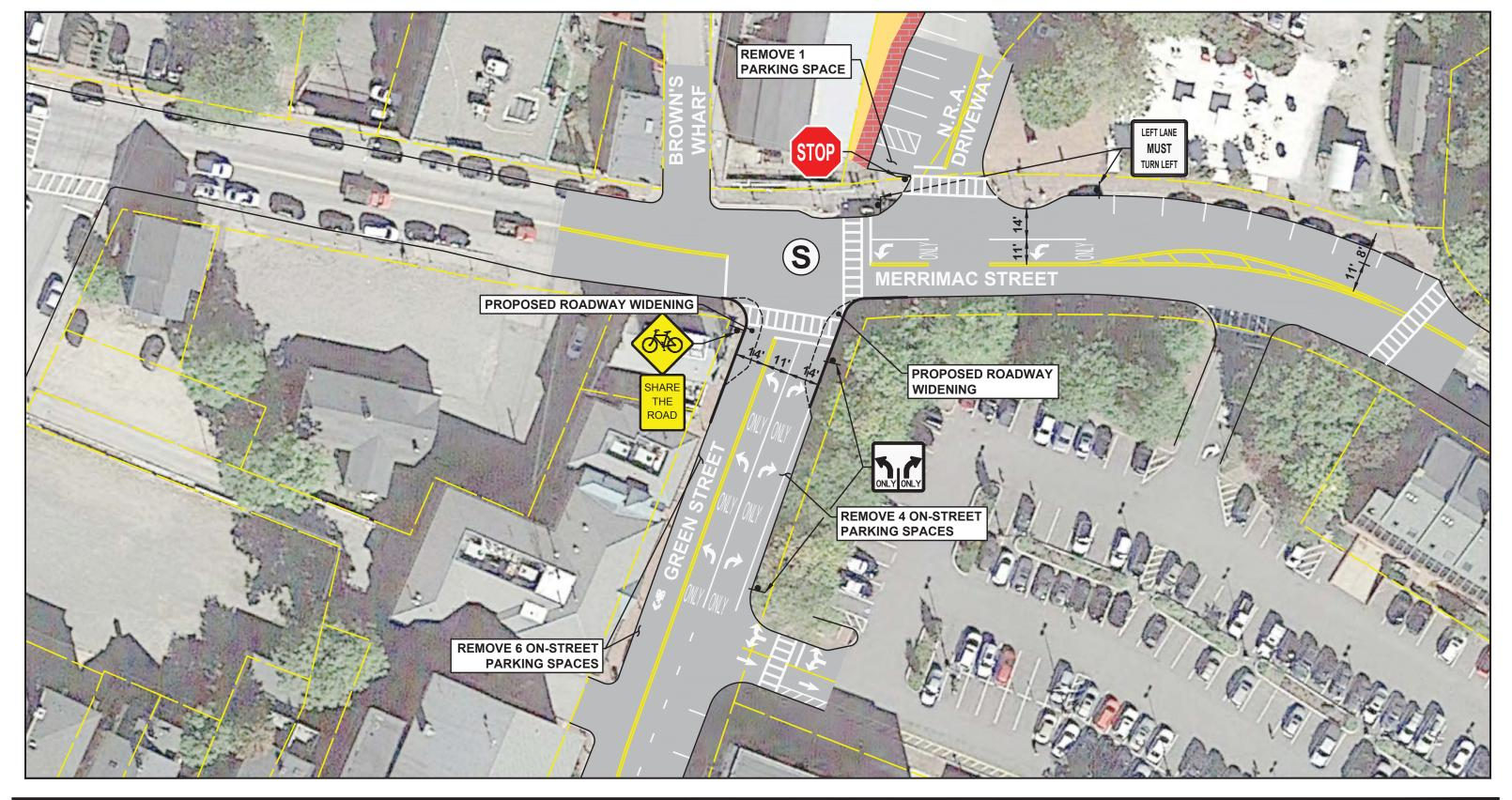




PROPOSED TRAFFIC SIGNAL PHASING



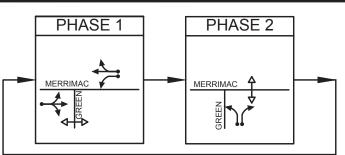
Downtown Circulation Study Newburyport, Massachusetts Merrimac St./Green St. Conceptual Design Alternative 2A Full Traffic Signal Control

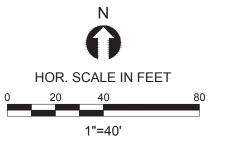


P:\32030\143-32030-15001\CAD\ModelFiles_HD (Roadway Concept Design - GREEN AT MERRIMAC_ALT2B).dwg 12/6/2018 11:23:47 AM



100 Nickerson Road Marlborough, MA 01752 508.786.2200 www.tetratech.com PROPOSED TRAFFIC SIGNAL PHASING





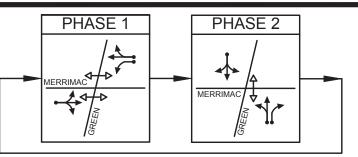
Downtown Circulation Study Newburyport, Massachusetts Merrimac St./Green St. Conceptual Design Alternative 2B Partial Traffic Signal Control

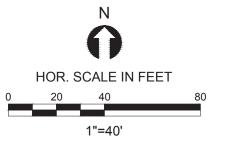


P:\32030\143-32030-15001\CAD\ModelFiles_HD (Roadway Concept Design - GREEN AT MERRIMAC_ALT3).dwg 12/6/2018 3:10:22 PM

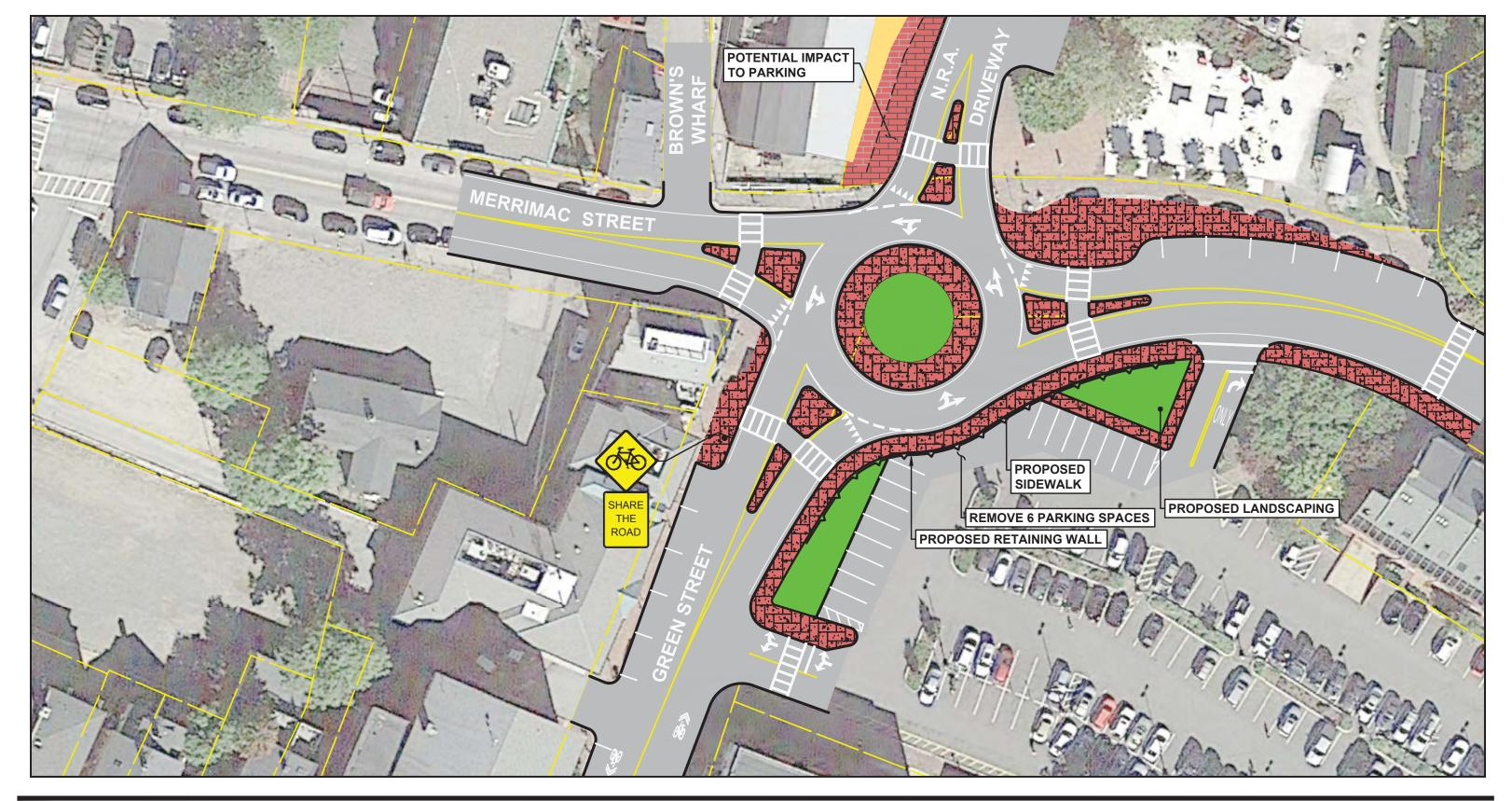


100 Nickerson Road Marlborough, MA 01752 508.786.2200 www.tetratech.com PROPOSED TRAFFIC SIGNAL PHASING





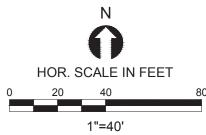
Downtown Circulation Study Newburyport, Massachusetts Merrimac St./Green St. Conceptual Design Alternative 3 Realigned Green St. and Full Signal Control



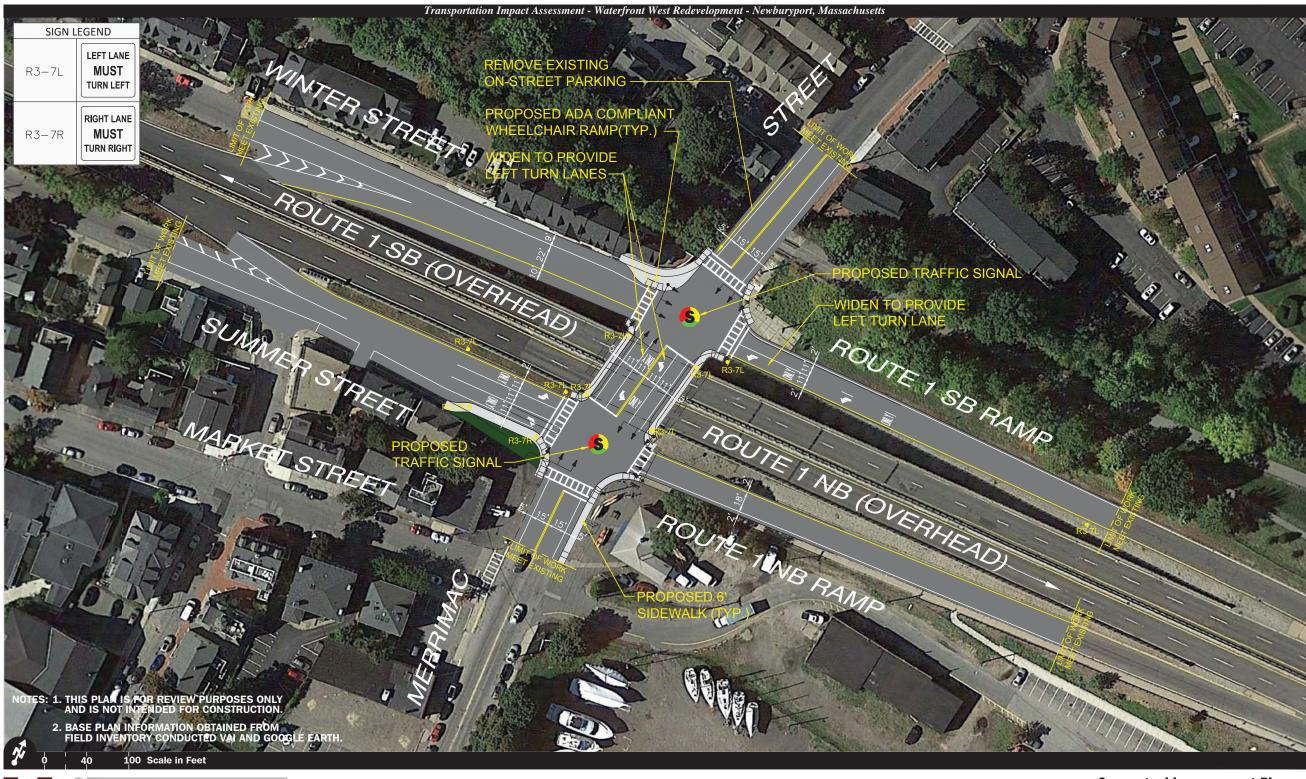
P:\32030\143-32030-15001\CAD\ModelFiles_HD (Roadway Concept Design - GREEN AT MERRIMAC_ALT4).dwg 12/6/2018 4:31:51 PM



100 Nickerson Road Marlborough, MA 01752 508.786.2200 www.tetratech.com



Downtown Circulation Study Newburyport, Massachusetts Merrimac St./Green St. Conceptual Design Alternative 4 Roundabout Control





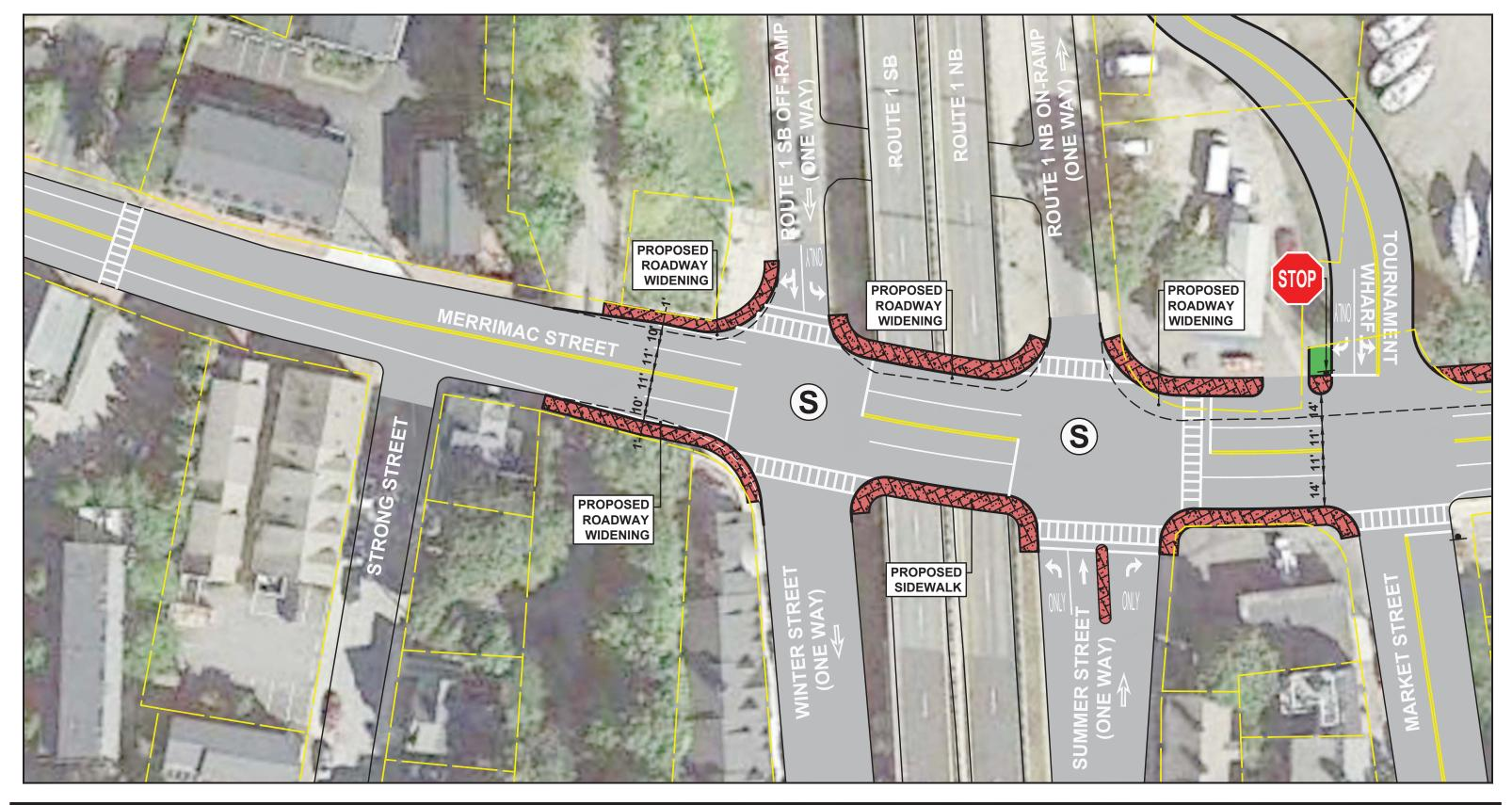
Conceptual Improvement Plan Merrimac Street at Summer Street, Winter Street and Route 1 Ramps

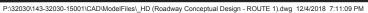
TETRATECH

100 Nickerson Road Marlborough, MA 01752 508.786.2200 www.tetratech.com

Downtown Circulation Study Newburyport, Massachusetts

Merrimac St. oute 1 amps Conceptual Design y others

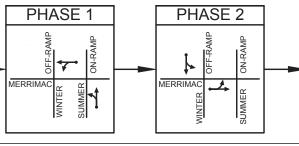


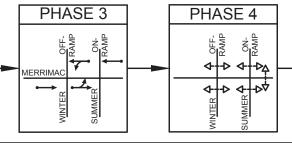


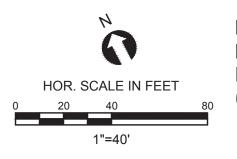


PROPOSED TRAFFIC
SIGNAL PHASING









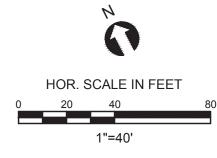
Downtown Circulation Study Newburyport, Massachusetts Merrimac St./Route 1 Ramps Conceptual Design



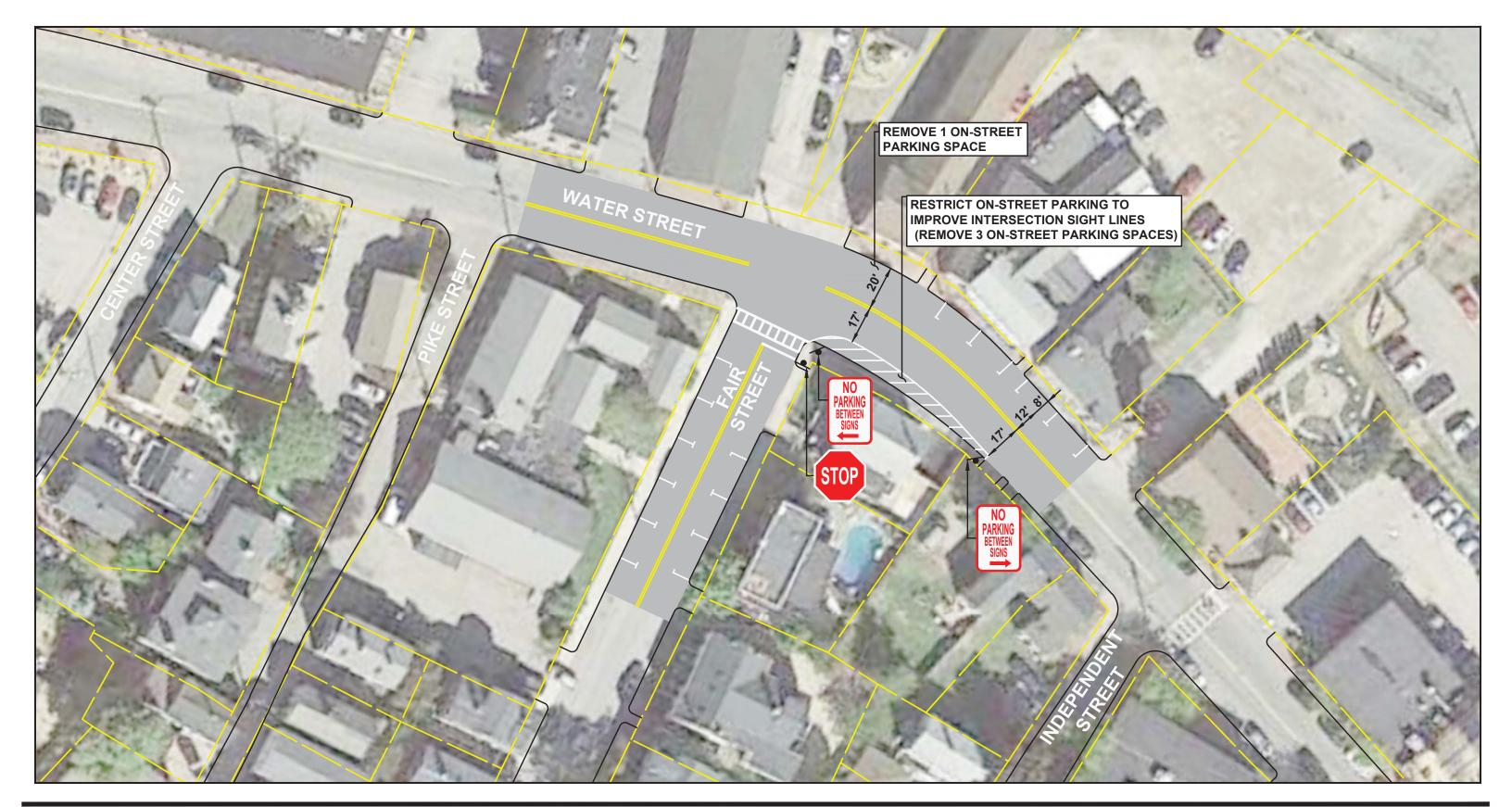
P:\32030\143-32030-15001\CAD\ModelFiles_HD (Roadway Conceptual Design - ROUTE 1).dwg 12/4/2018 7:11:09 PM



100 Nickerson Road Marlborough, MA 01752 508.786.2200 www.tetratech.com



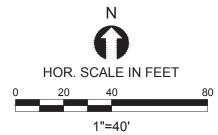
Downtown Circulation Study Newburyport, Massachusetts Merrimac St./Route 1 Ramps Conceptual Design



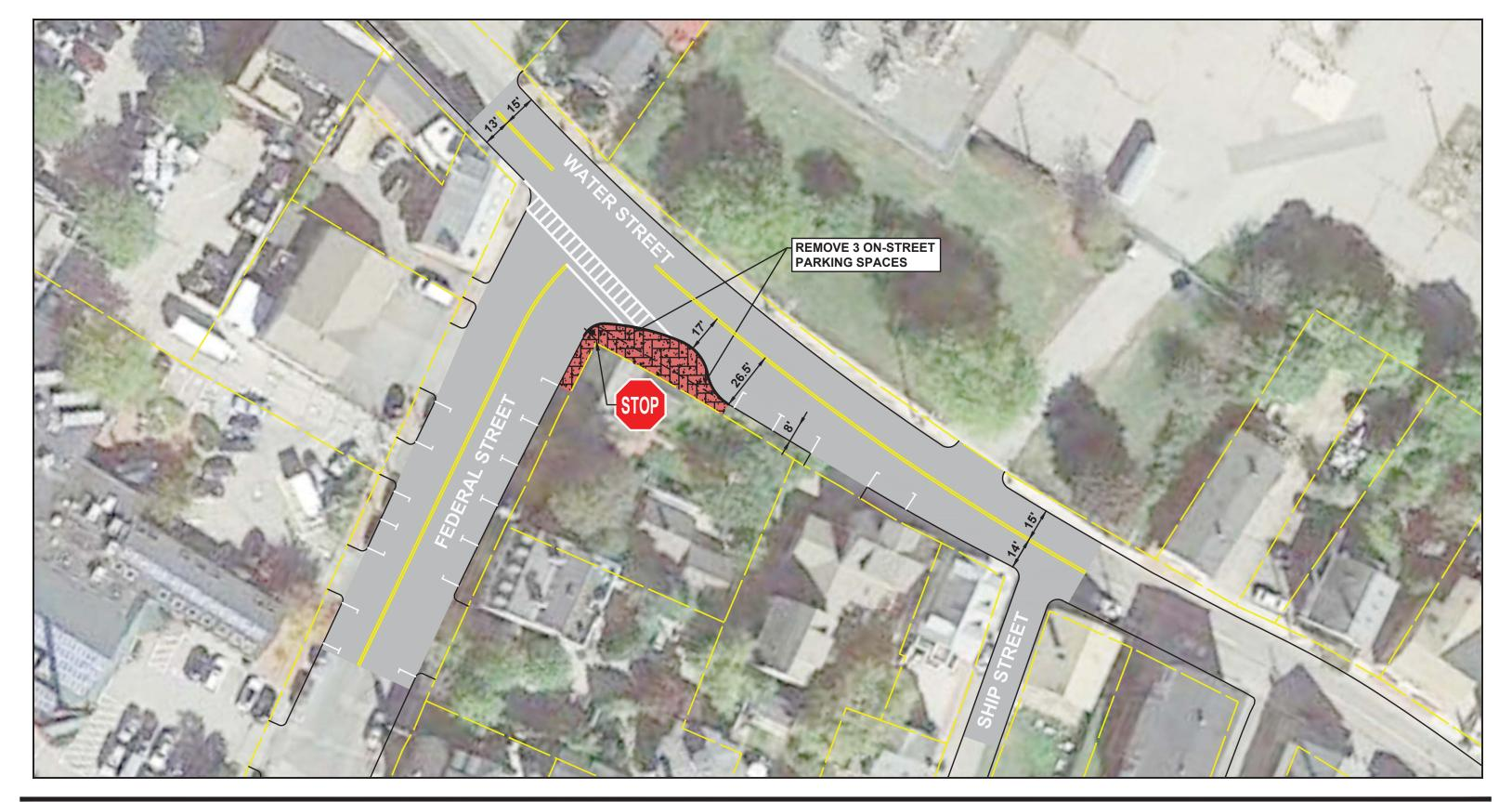
P:\32030\143-32030-15001\CAD\ModelFiles_HD (Roadway Concept Design - WATER INTS).dwg 12/4/2018 7:17:30 PM



100 Nickerson Road Marlborough, MA 01752 508.786.2200 www.tetratech.com




Downtown Circulation Study Newburyport, Massachusetts Water St./Fair St. Conceptual Design



P:\32030\143-32030-15001\CAD\ModelFiles_HD (Roadway Concept Design - WATER INTS).dwg 12/4/2018 7:17:30 PM



100 Nickerson Road Marlborough, MA 01752 508.786.2200 www.tetratech.com



Downtown Circulation Study Newburyport, Massachusetts Water St./Federal St. Conceptual Design