## Massachusetts Cultural Resource Information System

## **Scanned Record Cover Page**

Inventory No: NWB.620

**Historic Name:** 

**Common Name:** 

Address: 12 Atwood St

City/Town: Newburyport

Village/Neighborhood:

**Local No:** 439; 19-15

Year Constructed: R 1790

Architect(s):

Architectural Style(s): Federal


**Use(s):** Single Family Dwelling House

Significance: Architecture

Area(s): NWB.D: South End District

NWB.L: Newburyport Historic District

**Designation(s):** Nat'l Register District (8/2/1984)



The Massachusetts Historical Commission (MHC) has converted this paper record to digital format as part of ongoing projects to scan records of the Inventory of Historic Assets of the Commonwealth and National Register of Historic Places nominations for Massachusetts. Efforts are ongoing and not all inventory or National Register records related to this resource may be available in digital format at this time.

The MACRIS database and scanned files are highly dynamic; new information is added daily and both database records and related scanned files may be updated as new information is incorporated into MHC files. Users should note that there may be a considerable lag time between the receipt of new or updated records by MHC and the appearance of related information in MACRIS. Users should also note that not all source materials for the MACRIS database are made available as scanned images. Users may consult the records, files and maps available in MHC's public research area at its offices at the State Archives Building, 220 Morrissey Boulevard, Boston, open M-F, 9-5.

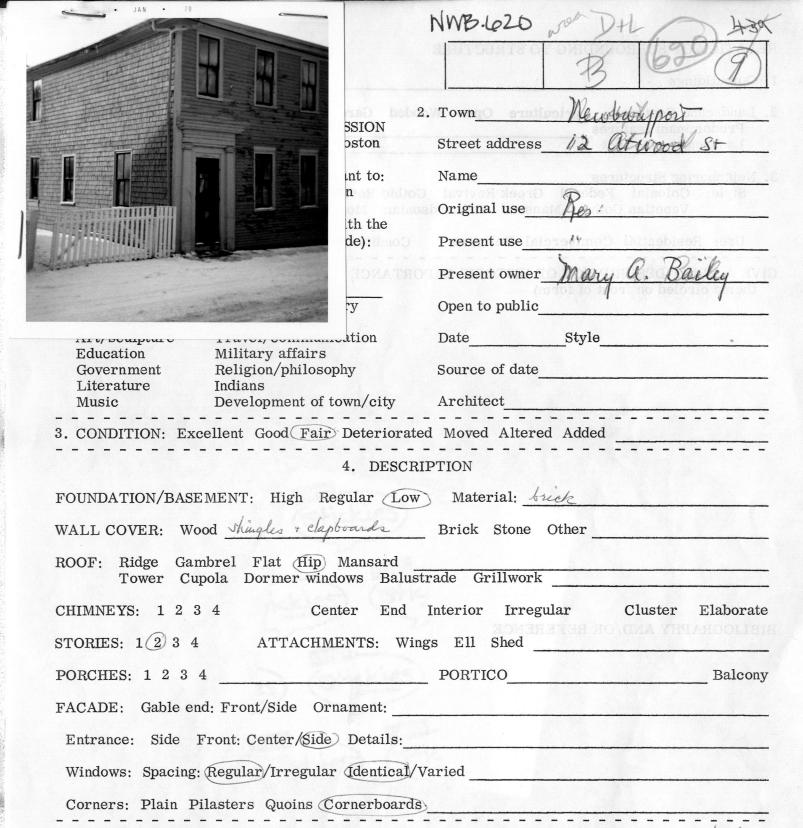
Users of this digital material acknowledge that they have read and understood the MACRIS Information and Disclaimer (http://mhc-macris.net/macrisdisclaimer.htm)

Data available via the MACRIS web interface, and associated scanned files are for information purposes only. THE ACT OF CHECKING THIS DATABASE AND ASSOCIATED SCANNED FILES DOES NOT SUBSTITUTE FOR COMPLIANCE WITH APPLICABLE LOCAL, STATE OR FEDERAL LAWS AND REGULATIONS. IF YOU ARE REPRESENTING A DEVELOPER AND/OR A PROPOSED PROJECT THAT WILL REQUIRE A PERMIT, LICENSE OR FUNDING FROM ANY STATE OR FEDERAL AGENCY YOU MUST SUBMIT A PROJECT NOTIFICATION FORM TO MHC FOR MHC'S REVIEW AND COMMENT. You can obtain a copy of a PNF through the MHC web site (www.sec.state.ma.us/mhc) under the subject heading "MHC Forms."

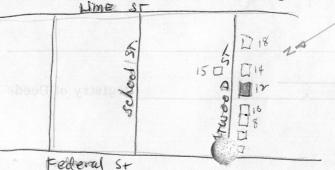
Commonwealth of Massachusetts
Massachusetts Historical Commission
220 Morrissey Boulevard, Boston, Massachusetts 02125
www.sec.state.ma.us/mhc

This file was accessed on:

Thursday, April 17, 2014 at 5:22: PM



nearest cross streets and other buildings



5. Indicate location of structure in relation to 6. Footage of structure from street 2 2 Property has /4' feet frontage on street

> Recorder RW Sloane For Kenburyport Historic Commission Date 1/23/70

SEE REVERSE STOE

<ol> <li>Outbuildings</li> <li>Landscape Features:         Predominant feature         Landscape architect     </li> </ol>		oded Garden: Formal/Inform	nal
Venetian Got	ederal Greek Revival G hic Mansard Richardso		Lombard Rom.
	TION OF HISTORIC IMPO	DRTANCE OF SITE (Refer and	elaborate on
			Agriculture Architechire
			Art/sculpture
	ephA Therest A beyond be		
BIBLIOGRAPHY AND/O	REFERENCE		
		rout Contex/Side2 Details	
	Pholony		
	6. Foclage of streoure fi Property has		
RESTRICTIONS	Recorder / W. Corte-	100	
Original Owner:  Deed Information: Book	NumberPage	+ - 1	_Registry of Deeds